

# Efficient Supervising System for Aquatic Region Using Wireless Radar

Dr.N. Kanya<sup>1</sup>; Dr.M. Rajkumar<sup>2</sup>; Dr.S.P. Rajakumar<sup>3</sup>; Dr. Pacha Shobha Rani<sup>4</sup>; G. Sandhiya<sup>5</sup>
<sup>1</sup>Professor, Department of IT, Dr.M.G.R Educational and Research Institute, India.
<sup>1</sup>kanya.v@drmgrdu.ac.in
<sup>2</sup>Associate Professor, Department of CSE, R.M.D. Engineering College, India.
<sup>3</sup>Professor, Department of CSE, Dr. M.G.R Educational and Research Institute, India.
<sup>4</sup>Associate Professor, Department of CSE, R.M.D. Engineering College, India.
<sup>5</sup>Assistant Professor, Department of ECE, R.M.K. College of Engineering and Technology, India.

#### Abstract

Wireless Radar setup is created in the Aquatic Basis Observation Scheme within and around Chennai. The three fragments are divided into Aquatic adjacent Radar and Total Dissolve Solids radar measured at ppm (parts per million), where the merging takes place in a more precise way with a complex external and external water level or in terms of groundwater extension. The work is credible with the illumination and visibility of finding a marine strategy that looks at a building strategy. This method is an auto-correction technique that is under the process of aquatic malaise. Accuracy is a strength of  $\pm 0.05$  for Hydrogen separation and ranges from 0 to 14 in the solution scale. Various water-based radar with high-performance equipment is set up in clusters to integrate surveillance systems around the water to detect unusual limits. The steering scheme has the ability to view the standard.

Key-words: Aquatic Level Radar, Total Dissolved Solids Radar Secluded Supervising.

# 1. Introduction

The aquatic structure, which contains the outdoor water vapor of the rainwater secretion is divided into waterways resembling rivers, lakes, tanks, mountains, bogs, winds, and with or without deep dampens. The rapid transformation or degradation of the aquatic environment was now seen to be more complex, with the former rehabilitation of conservation areas becoming apparent [1,2].

With this in mind the aquaculture monitoring system where routine procedures are performed on the management of water reservoirs and water-resistant contaminants that occur in the water, it is found to be even more necessary. Water monitoring systems create pluses and side effects:

1) Synthetic sample of simple water elevation with detection processes and subsequent room degeneration. This process calls for cases in the separating sections of the river and oceans in relation to the exploration that occurs fluctuating after multiple periods [3,4].

2) Automatic and static evaluation of the watershed limits of the reflex view as the management of replacement sites [5]. Luxury strategies and results are passed on to a natural integration system.

3) Water-based planning with advanced technology, viz. to indicate the increase in electrical energy in the chemical elements [6-8] that are acceptable and unbreakable to exist in the existing monitoring stage.

4) The expertise in monitoring the quality of water is carried out by water sensitivity when toxic ingredients occur in aquatic species to report water volume estimates. The processes therefore affect the expected access aimed at monitoring the aquatic atmosphere.

Good marine speculation is fast and accurate in the research and development of water-based expertise in order to gather the key mechanisms in the preparation and integration of air-conditioned and air-conditioning spies to prevent water pollution [9].

This document directs and ripens a water-based monitoring system that is integrated into an active Wireless Sensor Network that manages water surveillance in the production pool, so that it can be seen remotely and excluded from seawater contamination. The next section marks the complete business management system. The business component of this section combines hard and soft-ware materials with unattainable access [10].

## 2. Literature Review

Rain survives many problems due to the abundance of water, surprisingly in unreliable squat areas and the survival of aquatic organisms from the ground [11-13]. The current era of multi-machine expansion, radar detection monitoring, resistance testing, is considered and achieved [14]. The proposed work proposes that the formulation of scheme principles and the use of abundance and the marine element monitor among non-hazardous projects to supply material agencies [15,16]. Instead of the addictive pastures which are pillars and ultra-sonic radars that focus on the resilient malaise device. Recommended program to provide basic connectivity in balanced water, distribution

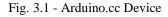
and beyond. The storage area is broken [17] due to the strength of the test. Limited check capacity included in water and unfinished goods, controlled equipment, incorrect setup process in addition to continuous low setup [18,19]. Stumpy control wireless radar has industries that aim to monitor and replace delivery nets in water during blood circulation. Linking involves a small amount of H2O equivalent to the size of a unit with transmission particles and access nodes.

### 3. Projected Procedure

Arduino.cc is driven by unstructured consumer development that is not restricted to the intentions and creativity of small slat regulators in formulating key policies. The board is set with expandable input and output pins in the ATmega 328P setting and the panels remain technically open during the pre-assembled process.

Arduino.cc's woodworking techniques use microchips and controls. The slats meet the practical series of proto-typing with subjects that make a cardinal and the similarities are watching / exiting the development panels. Minor controls are pre-determined by software design manuals. Adding standard compounds to the work of thearduino.cc requires a change in the philological function.

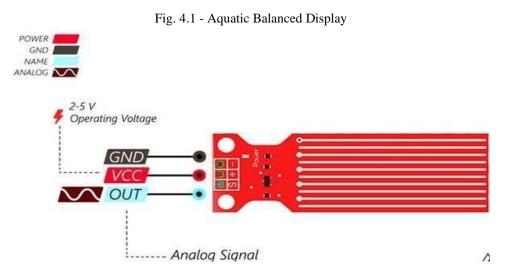
Arduino.cc's small controls summarize the new data in the boot-loader configuration database cipher with a processor-linked configuration. Special panels such as the Automatic Voltage Regulator of the chip containing the U-S-B of its In Circuit Serial Programming controller with I2C read / write pins. The standard Voltage Regulator is always a complex device for SRAM recognition and flash memory process as shown in Figure 3.1.





#### 4. Aquatic Balanced Radars

Level sensors detect fluid and fluid levels as well as stem stiffness, including slurries, granular substances, and powders that reflect the upper surface area. The propellers become basically owned by their owners (or other visible limits) due to gravity even though most of the solid metal piles on the resting edges to the top. An immeasurable object can be inside a manager or it can be in its normal structure (e.g., a stream or a lake). Level of measurement can be persistence or point estimates. The corresponding level sensors measure the level within the predefined setting and determine a certain amount of object in a particular area, while the level-level sensors simply indicate whether the object is above or below the receiving point. For the most part the latter levels see unnecessarily high or low levels.



There are many physical and application factors that influence the choice of a strategy to assess the appropriate level of modern and business processes. [1] Selection models include physical activity: stage (liquid, solid or loose), temperature, weight or vacuum, science, moderate dielectric stability, moderate intensity (gravity), turbulence (activity), turbulence noise or electric, vibration, mechanical stun, tank or receiver size and condition. Equally important are the requirements of the application: value, clarity, appearance, response rate, alignment of order or arrangement, body size and instrument placement, monitoring or controlling fixed or different (point) standards. To put it bluntly, standard sensors are one of the most important sensors and play an important role in compiling consumer / modern applications. Similarly with a variety of sensors, standard sensors are accessible or can be programmed using a combination of detection levels. Determination of the appropriate type of sensor to match the need for the app is essential.

#### ISSN: 2237-0722 Vol. 11 No. 2 (2021) Received: 08.04.2021 – Accepted: 30.04.2021

# Applications:

- Monitoring of groundwater levels
- Low water slug test
- Focus points
- Output can depend on the model
- A small or appropriate width reduction can be used for construction.
- A low profile setting site can be made using the pressure sensors by logging in to the data. Easy to present, go ahead and fix.

# Obstacles:

- It usually depends on the longevity and the temperatures. However, they are in water where the temperature is usually stable. It is wise to check the repair from time to time.
- Pollution or erosion by direct submission to water may affect learning.
- Models are available in a wide range of weight that should be known at the time of purchase.
- Some models require a breathing tube in the link to refer to the barometric weight for best accuracy.
- Some models have a sensory head that can be damaged by hand with human touch or different articles.

# 5. pH Sensor

pH is the numerical expression of a gram compared to each liter of concentration of hydrogen particles in any system. Varies between 0 and 14. It is the logarithmic measurement of molecules of hydrogen particles per liter of formulation. Arrangements with a pH value between 0 to 7 acid preparations have a high centralization of hydrogen particles although arrangements with a pH value between 8 to 14 are basic systems with minimal hydrogen fixation. Arrangements with a pH ratio of 7 are neutral arrangements. Measuring pH gives the amount of alkalinity or sharpness of the reaction.

# Highlights:

- Check blood pH level, which should be between 7.35 and 7.45.
- Assess the soil pH level to improve the yield accordingly as indicated by requirements.

- Checking the pH of the rain so that we can distinguish the pollutants in the air, if the rainwater eventually becomes acidic.
- Check the pH of many other daily ingredients such as milk, purifier and so on.

Ways to Use pH Sensor:

- An indicator thread is used that when inserted into a response, change the input in the same way. The strand is removed and the insertion is combined with the insertion of the blurring frame to select the corresponding pH value.
- A pH indicator fluid is used when a latent solution is applied to that liquid and the modified shade of the liquid is combined with a well-accessible shade in the blowing wheel to select the pH.
- A pH sensor is used where the test can be basically embedded within the setting and pH application should be possible.

Positive Conditions:

• They provide continuous measurement.



## 6. TDS Sensor

The Grove-TDS sensor separates Total Dissolve Solids (TDS) levels in water that can be used to indicate water quality. The Grove-TDS sensor can be used in water quality applications, for example, TDS meter, well water, aquarium, hydroponics, and so on. It supports 3.3 / 5V input power and  $0 \sim 2.3V$  Voltage output which makes it easy to complete with all Arduino Boards. The sensor also provides a waterless test, making the testing process much easier to deal with.

TDS = Total Soluble Solidity, is part of the composite component of all inorganic and natural organisms present in water. Often, the higher the TDS value, the more objects are dispersed in the water. As a result, very high levels of Total Dissolve Solids (TDS) may indicate that contaminated water can pose a social hazard.

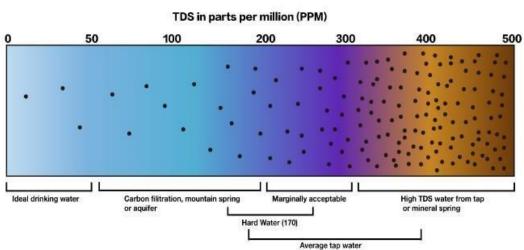


Fig. 6.1 - TDS in PPM Application

TDS / TDS meter analyzer:

- Swimming pool
- Aquarium
- Water sources
- Hydroponics

Grove Detection - TDS Sensor

- Input Voltage: 3.3 / 5V
- Output Voltage: 0 ~ 2.3V

Current Performance: 3 ~ 6mA TDS Scale: 0 ~ 1000ppm

• Power LED indicator



### 7. Domain

Internet of Things (IoT) is a system of compatible computing devices, electronic and digital devices, objects, animals or people who are given unique identifiers (UIDs) and the ability to transmit data over the network without the need for person-to-person or human-computer communication.

The meaning of the Internet of Things has changed as a result of the integration of many technologies, realtime analytics, learning equipment, sensors, and embedded systems.

Traditional fields for installed systems, wireless sensor networks, control systems, automation (including home and construction automation), etc. all contribute to the empowerment of the Internet of Things. In the consumer market, IoT technology is closely related to "smart home" products, which include devices and electronic devices (such as lighting fixtures, thermostats, home security systems and cameras, and other home appliances) that support one or more common environment, and can be controlled by compatible devices. and that ecosystem, such as smart phones and smart speakers.

There are many serious concerns about the risks to IoT growth, especially in the privacy and security areas; and as a result industries and governments are taking steps to address this.

In short, Internet of Things is the idea of connecting any device (as long as it has a key on / off) to the Internet and other connected devices. IoT is a huge network of social networks - all collecting and sharing information about how they are used and the environment.

That includes a number of unusual items of all kinds and sizes - from smart microwaves, which automatically cook your food for the right amount of time, to self-driving cars, their sophisticated sensors that find their way, to wearable fitness devices that measure your heart rate and number of steps taken that day. using that knowledge to suggest exercise programs that are right for you.

There are even connected footballs who can track how far they are thrown and record those numbers with an app for future training purposes.

Devices and built-in sensors are connected to the Internet of Things, which collects data from different devices and uses analytics to share the most important information and applications designed to address specific needs.

These powerful IoT platforms can pinpoint exactly what information is useful and what can be safely ignored. This information can be used to identify patterns, to make recommendations, and to identify potential problems before they arise.

For example, if I have a car manufacturing business, I might want to know what are the preferred materials (leather seats or alloy wheels, for example). Using the Internet of Technology, Use the sensors to find out which places in the showroom are most popular, and where customers stay longer. With the understanding given to advanced analytics comes the power to make processes work better. Smart and programmatic means means that you can make certain tasks work, especially if this is repetitive, routine, time-consuming or dangerous. Let's look at some examples to see what this looks like in real life.

# 8. Cloud Computing

Cloud computing is a much-needed access to computer system resources, especially data storage and computing power, without any user-friendly management. This term is often used to describe data centers available to multiple users via the Internet. Big clouds, popular today, often have functions that are distributed across multiple locations from central servers. If the user connection is too close, it may be displayed as a queue server.

Advocates for public and hybrid clouds say cloud computing allows companies to avoid or reduce past IT infrastructure costs. Sponsors claim that cloud computing allows businesses to make their systems run faster, with better management and less maintenance, and that it enables IT teams to quickly deploy resources to meet dynamic and unexpected needs. Cloud providers often use a "pay-as-you-go" model, which can lead to unexpected operating costs if managers are unfamiliar with cloud pricing models.

The availability of high-end networks, costly computers and storage devices and the widespread adoption of hardware virtualization, service-oriented design and autonomic and utility

computing have led to the growth of cloud computing. By 2019, Linux was the most widely used operating system, including Microsoft offerings and is therefore described as the most important.

The Cloud Service Provider (CSP) will view, maintain and collect data on fire fighters, to identify intrusion and / or conflicting action frameworks and to disseminate information within the network.

The public cloud shares infrastructure between several organizations from a specific community with the same problem (security, law enforcement, regulatory powers, etc.), whether they are managed internally or by a third party, and can be held internally or externally. Costs are still distributed to fewer users than public clouds (but in addition to private cloud), so only some useful computer storage costs are reached. A cloud-based platform can be integrated into a set of devices in various locations, connected to a single network or hub service. It is possible to distinguish between two types of distributed cloud: a public service computer and a voluntary cloud.

The use of social media is this kind of distributed cloud results from a larger definition of cloud computing, because it is more similar to a computer distribution than cloud computing. However, it is considered a small component of cloud computing.

Voluntary cloud of volunteer cloud is identified as a crossroads of public roads and cloud resources, where cloud infrastructure is built using voluntary resources.

Many challenges arise from this type of infrastructure, due to the instability of the resources used to build it and the dynamic environment in which it operates. It can also be called partner clouds, or ad-hoc clouds. An exciting initiative on such a side is Cloud @ Home, which aims to utilize cloud-based infrastructure using voluntary resources that provide a business model to promote donations through a refund.

#### 9. Conclusion

Remote sensor configuration is created with the desire to manage the issue of the lack of an effective domain monitoring framework. This test framework consists of three sections: data centers, information channel and remote view focus. It provides us with useful features, for example, large test scores, flexible alignment, low power consumption, minor damage to the common area and minimal effort.

# References

Jin, D.L., & Liu, Y.W. (2006). Summary of Water Environment. The Odor of Water, 27, 33-36.

Akyildiz, L.F., Su, W., Sankarasubramaniam, Y., & Cayirci, E. (2002). Cord Nerve Networks: Research. *Computer network*, *38*, 393-422.

EmNetLLC.Technology. http://www.heliosware.com/technology.html

CSIRO ICT Center. Wireless Network Devices.

Seders, L.A., Shea, C.A., Lemmon, M.D., Maurice, P.A., & Talley, J.W. (2007). LakeNet: Integrated Nerve Network of Natural Sensors in Pools Status. *Engineering Science*, 24(2), 183-191.

O'Flynn, B., Martínez-Català, F., Harte, S., O'Cemeteries, C., Cleary, J., Slater, C., Regan, F., Diamond, D., & MurpHy, H. (2007). Smart Coast: Wireless Network of Water Level Monitoring Network. *32nd IEEE Conference of Local Computer Networks*, 815-816.

Yang, X., Ong, K.G., Dreschel, W.R., Zeng, K., Mungle, C.S., & Grimes, C.A. (2002). Design of Long-Term Wire Network. *In-situ Monitoring for Wetlands. Sensors*, *2*, 455-472.

Jiang, P. (2007). Survey on key technology of WSN-based wetland water quality remote real-time monitoring system. *Chinese journal of sensors and actuators*, 20(1), 183-186.

Jiang, P., & Kong, Y. (2008). WSNs Video Video Base Design for WSNs Based on Water Environment Awareness. *Chinese Journal of Sensors and Actuators*, 21, 1581-1585.

Hu, D.C. (2003). Language Planning and MSP430 Development, Beihang University Press: Bejing, China.

Chipcon ASSmartRF ® CC2420 Preliminary Datasheet (rev1.2); Chipcon AS: Olso, Norway, June 9, 2004.

He, H.J., Yue, Z.Q., & Wang, X.J. (2009). Design and realization of wireless sensor network gateway based on ZigBee and GPRS. *In Second International Conference on Information and Computing Science*, 2, 196-199.

Ruiz-Garcia, L., Lunadei, L., Barreiro, P., & Robla, I. (2009). A review of wireless sensor technologies and applications in agriculture and food industry: state of the art and current trends. *sensors*, 9(6), 4728-4750.

Rhee, I.K., Lee, J., Kim, J., Serpedin, E., & Wu, Y.C. (2019). Clock sync on wireless sensor networks: Overview. *Sensors*, 9, 56-85.

Mills, D.L. (1991). Internet Time Sync: Protocol Time Network. *IEEE Transactions on Communism*, 39, 1482-1493.

Elson, J., Girod, L., & Estrin, D. (2002). Fine-grained network time synchronization using reference broadcasts. *ACM SIGOPS Operating Systems Review*, *36*(SI), 147-163.

Woo, A., Tong, T., Culler, D. (2003). Managing Challenges Leading to Multi-Hop Reliable Trust in Sensor Networks. *Proceedings of the first International Conference on Embedded Networked Sensor Systems*, 14–27.

Draves, R., Ipadhye, J., & Zill, B. (2004). Roadblocks with multiple radio, multiple wireless networks. *Procedures for the 10th Annual International Conference on Mobile Computing and Networking*, 114-128.