www.revistageintec.net ISSN: 2237-0722



The Evolution of the Chernozems in the Central Part of Russia and their Complex Analysis in Modern Conditions

Dmitry Ivanovich Shcheglov¹
Department of Soil Science and Land Management, Voronezh State University, Russian Federation

Voronezh, Universitetskaya Square, Russia.

¹dpoch@mail.ru

Abstract

An increasing anthropogenic impact on soils leads to qualitative and quantitative changes in chernozems, the richest soils on Earth. In this regard, the understanding of modern soil-forming processes is undoubtedly relevant because it will allow predicting the future state of not only soils, but also nature as a whole.

The methodology for studying the evolution of chernozems is based on a process-factor analysis of genetically conjugated and agrogenic series of chernozems of different taxonomic levels. The objects of the study were system complexes of soil series, including subtypes of virgin, arable, and irrigated chernozems in the central regions of Russia. The data obtained made it possible to identify patterns of variation in the composition and properties of virgin chernozems in a genetically conjugated series at a subtype level and in the series virgin land – arable land – irrigated arable land; we also detected the processes and factors that determine the nature and direction of changes in the composition and properties of chernozems in the studied series and determined the direction of anthropogenic evolution of chernozems.

The main provisions of the work conceptually develop the theory of the chernozem-forming process and serve as a theoretical basis for the development of models for the formation of the chernozem profile. Established quantitative and qualitative indicators of humus profiles of chernozems are important diagnostic features in the classification of these soils. The nature and direction of the chernozem evolution disclosed in the work can serve as the basis for long-term forecasting of the state of these soils and the development of a set of measures for their rational use and protection."

Key-words: Chernozem, Soil Formation, Soil Types and Subtypes, Morphological Characters, composition, Properties, Humus Profile, Anthropogenic Evolution.

ISSN: 2237-0722 Vol. 11 No. 2 (2021)

1. Introduction

In Russia, chernozems occupy an area of approximately 120 million hectares. This is only 7%

of the country's area, but this territory comprises more than half of Russian arable lands that yield

approximately two-thirds of all agricultural products produced in the country (Scherbakov, 2001).

Chernozem is a soil benchmark most clearly and fully reflecting the factors of soil formation

and soil properties. V.V. Dokuchaev called it the "king" of soils. But the natural perfection of

chernozem cannot withstand the accelerating process of modern soil evolution under the influence of

natural and anthropogenic factors. The anthropogenic variability of soils is based on the violation of

the quasi-equilibrium state between the factors of soil formation and the processes that make up the

essence of soil formation. Human economic activity mainly focuses on soil climate and biota. We

also witness direct or indirect influence of anthropogenesis on other factors. The purpose of this study

was to analyze the current state of chernozems and scientifically substantiate the direction of their

evolution under conditions of agrogenesis.

2. Materials and Methods

The issues of soil evolution have been relevant in soil science since the publication of V.V.

Dokuchaev's works. However, they were reflected in the works of many other researchers

(Aleksandrovsky, 1984; Gennadiev, 1986; Gerasimov, 1968; Rozanov, 2004). But under present

conditions of an increasing anthropogenic impact on the environment, the issue of transformation of

soil resources is becoming especially acute (Gennadiev and Ivanov, 1989). Despite the importance of

this problem, it still has no unambiguous solution due not so much to the complexity of the problem

itself as to the lack of methodological support, i.e. the impossibility of reconstructing the state of soils

in a single chronological series. A large number of modern scientific approaches and methods are

aimed at studying the evolution of soils (Gennadiev, 1978; Gennadiev and Ivanov, 1989; Scherbakov,

2001), although it should be recognized that none of them provides an unambiguous interpretation of

the issue in question – they only allow formulating hypotheses (Rozanov, 2004).

Due to the complexity and the relevance of the problems, the studies of natural and

anthropogenic chernozem evolution use comprehensive multilevel approach (Ivanova and Rozov,

1958).

ISSN: 2237-0722

Vol. 11 No. 2 (2021)

Received: 22.02.2021 - Accepted: 02.04.2021

The studies are based on the comparative geographic method of a complex multilevel study of

soil genetic profiles in the natural evolutionary conjugate and agrogenic series of chernozems in the

center of the Russian Plain.

The basis of the methodological approach to studying the evolution of chernozems were the

following principles: 1) determination of the leading factor and the main process that determine the

observed changes; 2) analysis of changes in the composition and properties of chernozems in the

genetically conjugated zonal and agrogenic series; 3) analysis of the correspondence of the nature and

direction of changes in properties, processes, and factors that determine them in the evolutionary

genetic subtype and agrogenic (virgin land – arable land – irrigated arable land) series; 4) paired

analysis of changes in direction of evolution of chernozems in the studied series.

The actual material was obtained by averaging large amounts of experimental data

characterizing the profile distribution of the studied characters for each taxon. Data arrays were

formed taking into account the features of type and intra-type variation of soil properties.

The study objects were the chernozems from the center of the Russian Plain, which includes

the territories of 6 Russian regions: Kursk, Oryol, Lipetsk, Tambov, Belgorod, and Voronezh.

The studies were conducted on podzolized, leached, typical, ordinary, and, in part, on

transitional to southern chernozems. The chernozems of only clay and heavy loamy particle-size

composition were analyzed.

The natural evolution of soils was studied in the evolutionary genetic series of chernozems

under natural vegetation in the reserved areas: Khripunskaya steppe, Kamennaya steppe, Streletskaya

steppe, Khrenovskaya steppe, as well as in fallow areas of Kursk and Oryol regions. Only sections

in undisturbed landscape-ecological conditions typical for chernozem formation were taken into

consideration.

3. Results

Morphogenetic characteristics of soils. A detailed study of morphogenetic properties showed

that soils of chernozem type under natural vegetation are characterized by a powerful, well-developed

profile; intensely dark, almost black color, gradually weakening with depth; well-defined granular

structure in most of the humus stratum; weakly compacted consistency, gradually increasing in the

lower horizons, the absence of noticeable signs of eluvial-illuvial differentiation of the profile; the

uneven, tongued border of the transition of the humus horizon into the parent rock; the presence of a

carbonate horizon, usually confined to the lower boundary of the humus stratum and characterized by

ISSN: 2237-0722

Vol. 11 No. 2 (2021)

Received: 22.02.2021 - Accepted: 02.04.2021

various forms of carbonate neoplasms. To the greatest extent, the noted typical features are expressed

in the central subtype – typical chernozems, where, according to many researchers, the maximum

intensity of the chernozem-forming process is observed (Aderikhin and Tikhova, 1963). The

chernozems to the north of the typical chernozems have more signs characteristic of humid soil types;

signs characteristic of arid soil types are more widespread in the south chernozems.

A significant transformation of morphological and morphogenetic properties is noted in arable

chernozems. At the first stages of cultivation, these transformations are localized in the upper part of

the soil stratum; at the subsequent stages, they spread deeper. Thus, modern agricultural use of

chernozems results in the following:

1. The transformation of the humus profile, manifested in a change in color, power, content,

and quality of humus.

2. Transformation of the carbonate profile, fixed in a change in its thickness, depth, forms of

newly formed carbonates, the nature of migration processes.

3. Formation of anthropogenic neohorizons: compacted ("sole shoe") in the lower part of the

arable layer, texture-clayed in the subhumus part, and iron segregation zone in the lower

part of the profile.

4. A change in the structural organization of the humus stratum of the profile, manifested in

the deformation of the shapes, sizes, cuts of pedals, their packaging, intrapedal

organization, etc.

5. Transformation of the soil mass consistency expressed in changes in the density of the soil

and its solid phase, soil porosity, etc.

6. The appearance (especially in old arable chernozems) of dusty-clayey-humus film

formations – a cutan on the edges of the pedals in the horizons AB and B.

The degree and nature of the manifestation of these phenomena increase depending on the

duration and intensity of soil use in agricultural production. They are most clearly expressed in

irrigated chernozems. At the same time, we admit that the listed morphogenetic changes of

chernozems under anthropogenesis are not limited to the noted phenomena.

Physical and water-physical properties of chernozems and their change in genetically

conjugated and agrogenic series. The soils with clay and heavy loam particle size distribution are

most common in the Central Chernozem region (Akhtyrtsev and Akhtyrtsev, 1993). As is known,

particles of silt and coarse dust prevail in the particle size fractions of these varieties – their share is

about 70%. Chernozems are also composed of fine, medium dust, and fine sand fractions, in

ISSN: 2237-0722

Vol. 11 No. 2 (2021)

descending order. Coarse and medium sand account for the smallest share (Scherbakov, 2001). An increase in particle size distribution, accompanied by an increase in the content of silt, fine dust, and a decrease in the number of coarse dust particles is clearly traced in the genetically conjugated series from podzolized to ordinary chernozems. This results in a change in the ratio of two dominant fractions in this series: silt and coarse dust. Silt and coarse dust particles predominate in ordinary chernozems; in typical chernozems, the content of these fractions is leveled, while in leached and podzolized, on the contrary, prevail coarse dust. Inside, the profile distribution of these fractions is characterized by an increase in the proportion of silt and a relative decrease in the dust fraction from top to bottom. In the process of soil formation, these processes intensify from southern to northern subtypes and in the virgin – arable – irrigated chernozems series. Thus, in arable chernozems, the silt balance in relation to the parent rock shifts in the negative direction compared to virgin analogues (Table 1). In turn, dehydration, the maximum intensity of which is observed in arable horizons, is enhanced in the series from ordinary to podzolized chernozems.

Table 1 - Claying Coefficient and Silt Balance in Virgin and Arable Chernozems

Depth, Chernozem subtype										
cm		Podzolized		Leached		Typical		Ordinary		
	R _c *	Balance	R _c Balance		R _c	Balance	R _c	Balance		
Virgin chernozems										
0-10	0.79	-17.1	0.85	-25.8	0.90	-17.7	0.92	-12.5		
20-30	0.84	-14.4	0.91	-13.5	0.90	-15.4	0.92	-11.3		
40-50	0.96	-0.3	0.97	-23.6	0.92	-12.2	0.96	-7.4		
60-70	1.00	+6.5	1.05	-6.5	0.94	-9.4	0.97	-6.5		
80–90	1,03	+9.2	1.00	-11.8	0.96	-8.7	0.99	+1.9		
100-110	1.10	+14.7	1,03	+5.9	1.01	+1.5	0.98	-0.7		
120-130	1,02	+11.3	1,02	+2.5	0.95	-4.7	0.99	+1.2		
140-150	1.00	ı	1.00	-	1.00	-	1.00	1		
Arable ch	ernozer	ns								
0–10	0.86	-30.4	0.82	-29.0	0.86	-25.4	0.85	-20.0		
20-30	0.81	-22.8	0.83	-23.5	0.93	-20.7	0.85	-18.5		
40-50	0.90	-23.7	0.90	-18.5	0.90	-19.5	0.90	-10.0		
60-70	0.92	-12.5	0.87	-19.5	0.97	-10.4	0.86	-14.5		
80-90	0.94	-11.2	0.93	-13.0	0.92	-13.4	0.93	-5.8		
100-110	0.94	-8.4	0.95	-11.7	0.95	-9.7	0.96	+1.5		
120-130	0.98	-7.6	0.95	-10.7	0.98	-4.0	0.97	+4.2		
140-150	1.00	1	0.95	-12.7	0.97	-3.5	0.92	-6.2		
190-200	-	1	1.00	-	1.00	-	1.00	-		

 R_c – coefficient of claying

Note. Decrease (-) or increase (+) in silt is expressed in relative percentages of its content in the rock

ISSN: 2237-0722 Vol. 11 No. 2 (2021)

In the structural-aggregate composition of virgin chernozems prevail monotypic aggregates of

a granular form, which are characterized by high water resistance.

To the greatest extent, these features are manifested in typical and ordinary chernozems.

The use of chernozems in agricultural production leads to an increase in the share of

aggregates over 10 mm, a decrease in the granular and dusty fractions, and a decrease in the water

resistance of structural elements (Akhtyrtsev and Lepilin, 1983; Berezin et al., 1983; Voronin et al.,

1986; Rode, 1984; Mordhorst et al., 2012). These negative changes progressively increase with the

use of chernozems in irrigated agriculture (Akhtyrtsev and Lepilin, 1979; Bondarev, 1982;

Scherbakov et al., 1988).

The study of the hydrological regime showed that in virgin chernozems, the greatest amount

of moisture, as a rule, is noted in the spring after snowmelt. During the growing season, virgin

vegetation expends moisture mainly from the upper meter layer, where the greatest seasonal changes

in humidity are observed (Orlov, 1985; Scherbakov, 2001).

In arable chernozems, the water regime is different. In the first half of the growing season, the

change in humidity in arable chernozems is quite close to that in chernozems under natural

vegetation. Differences are observed in the second half of summer. During this period, on the virgin

soil, the vegetation continues to grow and, therefore, to expend moisture, while on the arable land, the

desuctive expenditure of moisture ceases after harvesting, and it is deleted from the soil only as a

result of physical evaporation. The "underutilization" of moisture at the end of summer, as well as its

lower expenditure by cultivated vegetation during the growing season, determine the annual increase

in moisture compared to the steppe by an average of 20–40 mm with an oscillation ranging from 10

mm to 140 mm (Orlov, 1985). The annual underutilization of moisture leads to an increase in the

depth of spring moistening and more frequent, than on virgin soil, end-to-end wetting of the soil

profile. That is, although the water regime of arable typical chernozems remains periodical irrigation,

in quantitative terms it shifts in a more humid direction.

Under irrigation conditions, the water regime is characterized by a more frequent and deeper,

compared with non-irrigation cases, soaking of the soil-earth cover. The average annual increase in

moisture under these conditions is 50–80 mm. All this allows stating that during irrigation the water

regime of chernozems shifts by more than one subtype gradation in the humid direction.

Physical and chemical properties of chernozems and their change in genetically conjugated

and hydrogenated series. In virgin chernozems, the cation exchange capacity (CEC) in the upper

horizons averages 55 mmol (equiv)/100 g. In a genetically conjugated series of virgin chernozems, a

ISSN: 2237-0722

Vol. 11 No. 2 (2021)

regular increase in CEC ranges from 38 mmol (equiv)/100 g in podzolized chernozems to 55 mmol (equiv)/100 g in ordinary chernozems that is due to corresponding changes in the content of organic matter and silt fraction (Aderikhin and Tikhova, 1963). The degree of saturation with bases, as a rule, exceeds 90%. The largest share of exchangeable cations accounts for calcium (up to 80%); the proportion of magnesium averages 15% (Table 2). Absorbed H⁺ accounts for a small share of the cations, while exchangeable Na⁺ accounts for a small share of the southern subtypes. In the composition of the exchangeable cations of soils from podzolized to ordinary chernozems, we registered regular increase in the amount of exchangeable Ca²⁺ and Mg²⁺ and slight increase in the amount of exchangable Na ⁺ with a decrease in the content of absorbed H⁺. Among the studied subtypes, the largest proportion of calcium and the smallest proportion of magnesium are observed in typical chernozems. To the north and south of them, the percentage of calcium in SAC composition decreases markedly, while the proportion of magnesium increases. The indicated changes in the ratio of the exchangable cations of calcium and magnesium is due to the difference in the solubility of their salts, the strength of the bond with SAC, as well as to the change in the water regime of soils (Orlov and Biryukova, 1984; Samoylova et al., 1987; Samoylova et al., 1991).

Table 2 - The Content of Exchangeable Cations in Typical Chernozems in Different Lands (Average Data)

Depth,	Exchangeable cations, mmol (equiv)/100 g of soil										
cm	Ca ²⁺	Mg^{2+}	Na ⁺	\mathbf{H}^{+}	Ca ²⁺	Mg^{2+}	Na ⁺	\mathbf{H}^{+}			
Virgin soil (n=33)					Arable land (n=196)						
0-10	39.9	7.4	traces	3.1	38.0	5.4	0.2	3.3			
10-20	38.5	6.1	-	2.5	35.6	5.0	0.2	3.0			
20-30	36.7	5.9	-	2.0	35.7	5.0	0.2	2.9			
30–40	34.3	5.5	-	1.8	33.5	4.8	0.2	2.1			
40-50	32.0	5.0	-	1.2	32.8	4.7	0.2	1.8			
50-60	29.5	4.8	-	0.8	30.7	4.3	0.2	1.4			
60–70	28.2	4.8	-	0.6	30.4	4.4	0.1	1.1			
70–80	27.9	4.6	-	0	27.1	4.3	0.2	0.6			
80–90	24.7	4.1	-	0	26.4	4.2	0.1	0			
90–100	23.8	4.2	-	0	25.4	4.2	0.1	0			
Arable la	Arable land irrigated for 5 years (n=60)					Arable land irrigated for 13 years (n=60)					
0-10	36.1	3.1	0.6	3.0	34.4	4.9	0.5	3.3			
10-20	35.4	3.0	0.6	3.2	34.0	5.1	0.4	3.4			
20-30	34.8	2.9	0.5	3.0	33.5	5.1	0.4	3.0			
30–40	33.7	2.7	0.4	1.9	33.1	4.6	0.4	2.1			
40-50	32.4	2.7	0.3	1.4	32.7	4.2	0.4	1.6			
50-60	31.5	2.7	0.3	1.1	31.9	3.9	0.4	1.4			
60–70	30.3	2.3	0.4	0.8	29.9	4.1	0.3	1.0			
70–80	28.1	2.4	0.2	0.5	28.4	4.1	0.4	0.7			
80–90	26.1	2.3	Traces	0	27.2	3.8	0.4	0.6			
90–100	25.1	2.5	-	0	26.4	3.7	0.4	0			

ISSN: 2237-0722 Vol. 11 No. 2 (2021)

Plowing of virgin chernozems is accompanied by a noticeable transformation of SAC. First of all, we noted a 5–9% decrease of CEC in arable chernozems, a decrease in the content of exchangeable Ca²⁺ and Mg²⁺ by 4–9% and 20–30%, respectively. In most subtypes, the indicated changes occur mainly in the arable horizon, with the exception of podzolized chernozem, in which changes in the SAC are observed throughout the humus mass.

Along with this, in the SAC of arable chernozems, we observe an increase in the share of absorbed H⁺, which is recorded in cultivated soils, in the deeper layers of the profile compared to virgin differences (Table 2). In the series of subtypes under consideration, the greatest Ca ²⁺ losses are recorded in podzolized chernozems (approximately 9%) and somewhat less in ordinary chernozems (up to 4%). The amount of exchangeable Mg²⁺, on the contrary, decreases to a greater extent in ordinary chernozems (up to 30%) and to a lesser extent in podzolized ones (up to 20%). At the same time, the content of absorbed H⁺ increases as much as possible in podzolized chernozems and not so much in ordinary chernozems. In arable chernozems, especially in the upper horizons, the ratio of Ca²⁺ to Mg²⁺ increases to 6:1; 7:1 versus 5:1 for virgin differences, due to the displacement of exchangeable magnesium by hydrogen during acidification of the soil (Orlov and Biryukova, 1984; Ponizovsky *et al.*, 2001).

Irrigation of chernozems even with fresh waters (0.2–0.5 g/L) of sulfate-bicarbonate-calcium-magnesium composition has a powerful effect on the state of the SAC of chernozems. During irrigation, there is a decrease in the capacity of cation exchange in the upper layers of the soil and some increase in the underlying layer. In the composition of the SAC, the Ca ²⁺ content decreases while the content of Mg²⁺, Na⁺, and H⁺ increases. In accordance with this, the degree of unsaturation of SAC with bases is growing. SAC composition also changes in terms of the cation ratio. These changes are unidirectional and similar to those noted in the evolutionary-genetic series from ordinary to podzolized subtypes of virgin chernozems during the humidization of the water regime.

Carbonate profile of chernozems, its features, and the nature of evolution. An analysis of the data shows that, in general, the carbonate profile of chernozems can be conditionally divided into three horizons, characterized by certain gradients of changes in carbonate content and variational-statistical indicators. The upper horizon (leaching) is characterized by absolute minimum content of carbonates and gradient of its change with depth, as well as a weakly uniform, accumulative type of distribution. By the nature of the spatial variability of the trait, this part of the profile, in turn, is divided into two subhorizons: the uppermost layer – frontal leaching and the lower

ISSN: 2237-0722 Vol. 11 No. 2 (2021)

subhorizon — pulsation and migration processes (Afanasyeva, 1966) with the highest values of variation coefficients in the carbonate content. The horizon of intense illumination of CaCO₃ lying below is characterized by a maximum gradient of variation in its content with depth and a relatively high coefficient of variation of this indicator. The lowest carbonated strata (Mikhailova and Post, 2006a, 2006b; Khokhlova *et al.*, 2020) is characterized by a high content of carbonates and a minimum value of variation of the considered indicator, i.e. with a conservative state of the trait (Figure 1).

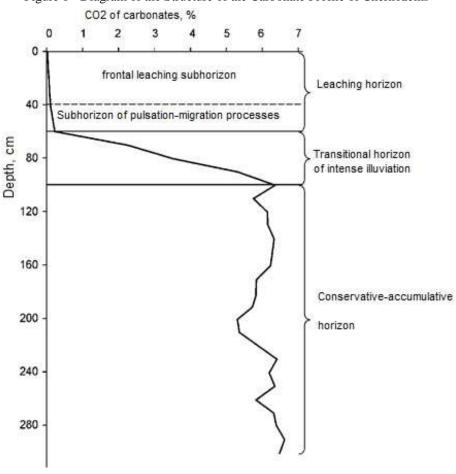


Figure 1 - Diagram of the Structure of the Carbonate Profile of Chernozems

The zonal series of chernozems preserved the considered typical structural features of the carbonate profile, but its morphogenetic parameters change significantly. In virgin chernozems, the moisture content increases from ordinary subtypes to podzolized soils. The carbonate profile shows, firstly, an increase in the thickness of the leaching horizon, and within the latter, an increase in the upper subhorizon, a decrease in the thickness of the subhorizon and in pulsation-migration processes; secondly, a decrease in the thickness of the transition horizon and, accordingly, sharpening

ISSN: 2237-0722 Vol. 11 No. 2 (2021)

the boundary of the transition to the carbonate stratum; and, finally, an increase in the gradient of changes in the concentration of carbonates with depth in the series of chernozems under

consideration.

In general terms, adequate changes in the carbonate profile are observed in the series virgin land – arable land – irrigated arable land. In particular, plowing of chernozems leads to increased mobility and a decrease in the amount of carbonates in the soil profile. At the same time, migration processes reach the highest intensity in the southern subtypes that is due to the proximity of the carbonate horizon to the surface and, accordingly, the frequency of its "capture" by descending-ascending currents of soil moisture. The latter circumstance often leads to a temporary increase in the boiling line and, accordingly, to alkalization of the soil medium in these subtypes of chernozems. In the northern subtypes, the corresponding soaking of the carbonate stratum in most cases coincides with the periodic soaking of the soil profile as a whole. This leads to a unidirectional increase in the removal of carbonates beyond the soil profile and, as a result, acidification of the soil

medium.

In irrigated chernozems, the seasonal dynamics of pulsation-migration processes is

characterized by a greater amplitude and frequency of oscillations that in the first stages of irrigation

often leads to alkalization of the upper horizons of the southern subtypes. Irrigation of the northern

subtypes is accompanied by unidirectional acidification of the soil. In general, under irrigation

conditions, the leaching zone expands, the carbonate content decreases over the entire profile, the

boiling line drops, the coefficient of variation in the carbonate content in the horizon of

pulsation-migration processes reaches a maximum and its lower boundary lowers, and the coefficient

of variation in the upper part of the carbonate strata slightly increases (Scherbakov, 2001).

The foregoing allows concluding that the distribution of carbonates in the profile of chernozems is the result of soil formation processes. Quantitative differences in the content of free carbonates and unidirectional morphogenetic changes in the carbonate profile of the considered soil series unambiguously testify to the genetical relationship of the latter with the hydrothermal regime

of soils and indicate its evolutionary direction towards neighboring, more humid subtypes.

Humus profile of chernozems and the direction of its evolution. Statistical analysis of a large number of humus profiles showed that in virgin chernozems in the studied region the distribution of organic matter as a whole is characterized by a uniformly accumulative type (Samoylova *et al.*, 1987; Mikhailova and Post, 2005; Zhang *et al.*, 2001). However, a detailed analysis of the distribution curve indicates that within the profile the type of distribution of humus is not the

ISSN: 2237-0722

Vol. 11 No. 2 (2021)

same – in the upper part (city A) it is regressively accumulative; in the middle part, it is uniformly accumulative; and in the bottom part, it is again regressive-accumulative. The gradient of the drop in the humus content in various parts of the profile changes in accordance with this distribution. In the upper layers, its value is maximal; in the lower layers, it is minimal (Table 3). The noted differences suggest that the processes of humus formation and humus accumulation are inadequate; they also allow making some conclusions on their role in various parts of the soil stratum.

Table 3 - Average Typical Indicators of the Content and Distribution of Humus in the Profile of Virgin Chernozems, % (n=96).

Depth,	_	Boundary		R	Depth,	_	Boundary		R
cm	X	values			cm	X	values		
		max	min				max	min	•
0–5	10.7	12.9	8.1	-	100–110	1.2	2.2	0.5	0.6
0–10	8.5	12.1	6.8	4.4	110–120	1.0	2.1	0.5	0.2
10–20	7.2	11.9	5.7	1.3	120–130	0.8	2.1	0.6	0.2
20–30	6.5	9.4	5.4	0.7	130–140	0.8	2.0	0.6	0.0
30–40	5.4	6.7	4.5	1.1	140–150	0.7	1.8	0.5	0.1
40–50	4.7	6.0	3.3	0.7	150–160	0.6	1.3	0.4	0.1
50–60	4.1	5.2	3.0	0.6	160–170	0.6	0.9	0.3	0.0
60–70	3.5	4.8	1.3	0.6	170–180	0.6	0.6	0.2	0.0
70–80	2.9	4.0	1.0	0.6	180–190	0.6	0.6	0.2	0.0
80–90	2.2	3.3	0.7	0.7	190–200	0.6	0.6	0.2	0.0
90–100	1.8	2.6	0.7	0.4	-	-	-	-	-

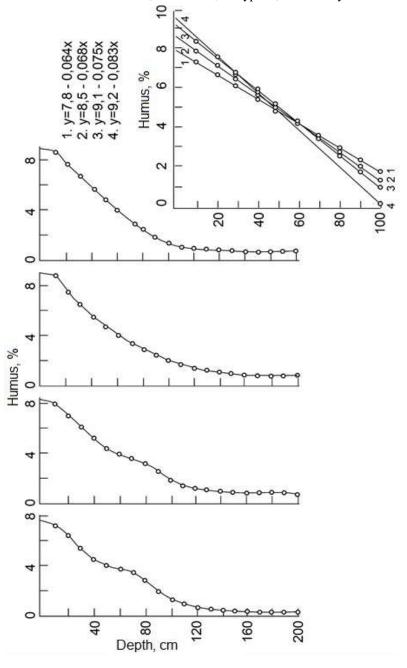
Note: X – weighted average; max, min – the maximal and minimal values of the trait; R – humus decrease gradient, in %/dm.

The noted features of the humus profiles of chernozems are quite well manifested in a genetically conjugated series of subtypes. Each subtype is characterized by characteristic drop gradient in the humus content or regression coefficient, which naturally increases from 0.064 in podzolized to 0.083 in ordinary chernozems. With increasing humidity, the type of distribution curve changes from uniformly accumulative in ordinary chernozems to eluvial-illuvial in podzolized

ISSN: 2237-0722 Vol. 11 No. 2 (2021)

chernozems (Figure 2). These changes occur against the background of unidirectional amplification of the factor causing the redistribution of organic substances in soils, i.e. water regime. Other known factors that determine the formation of the humus profile, namely, biological productivity, distribution of root systems, period of biological activity (Ramazanov, 1977), and others do not reveal such an unambiguous relationship that could explain the nature of the change in humus profiles in the considered series of soils.

Figure 2 - Profile Distribution, Equations, and Regression Lines of Humus in Various Subtypes of Virgin Chernozems: 1–Podzolized; 2–Leached; 3–Typical; 4–Ordinary.



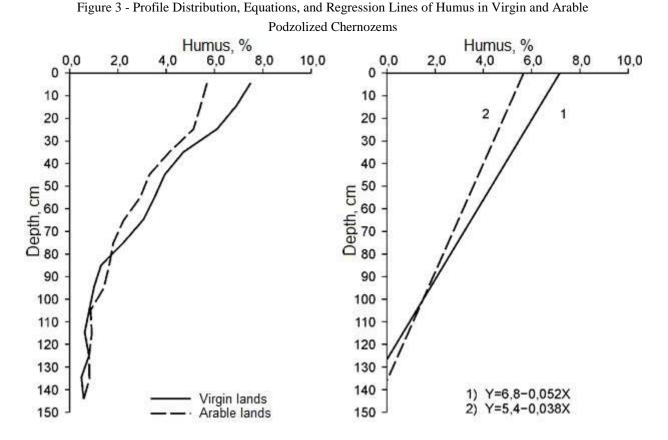
ISSN: 2237-0722 Vol. 11 No. 2 (2021)

The plowing of virgin chernozems leads to a significant decrease in the humus content in arable chernozems (Volkov et al., 2019; Bryk and Kołodziej, 2014). At the same time, we register inadequacy of humus losses in various subtypes and parts of the soil profile.

In ordinary chernozems, a decrease in humus is observed throughout the soil profile. In typical chernozems, it decreases significantly in the upper and lower parts of the humus layer and slightly increases as a result of redistribution in the middle part that generally leads to the appearance of signs of eluvial-illuvial differentiation of the humus profile in these chernozems, bringing them closer in the form of the profile distribution of humus to virgin leached differences.

In leached arable chernozems, as in ordinary arable lands, a decrease in humus is observed throughout the profile, but there is an increase in signs of illumination of humus in the horizon B and an increase in the intensity of a decrease in the reserves of organic substances in the lowest part of the humus and subhumus strata. As a result, the differentiation of the soil profile into eluvial and illuvial parts is intensified in leached arable chernozems whereas the humus profile is shortened, i.e. we register the signs observed by us earlier in virgin podzolized chernozems.

Podzolized chernozems under agricultural use undergo the greatest changes (Figure 3).



ISSN: 2237-0722 Vol. 11 No. 2 (2021)

In this subtype, we registered the maximum losses of humus throughout the layer. In general

terms, the humus distribution curve becomes wave-like. Based on the gradient of the fall in the

content, a more intensive removal is observed in the subsurface horizon and in the lower part of the

humus profile, which, ultimately, leads to a shortening of the humus profile as a whole and

intensification of the signs of the eluvial horizon in its middle part.

The involvement of chernozem soils in irrigated agriculture is accompanied by an

intensification of their dehumification. Thus, if for more than 200 years of use, the amount of humus

in the upper horizon of the non-irrigated arable soils decreased by 1.5–2.0% (Aderikhin and Tikhova,

1963), during approximately 10 times shorter irrigation period the loss of humus in the corresponding

layer was approximately 1.0% In the profile distribution of organic matter, the drop gradient of its

content decreases from 0.056 in rainfed soils to 0.048 in irrigated soils. Moreover, the organoprofile

of irrigated soils undergo the observed transformations due to a change in one factor - the water

regime. Comparing the data obtained, we can conclude that the evolution of the humus profile of

arable chernozems in the series virgin land – arable land – irrigated arable land is similar to that in the

series from ordinary to podzolized subtypes of virgin analogues.

4. Conclusion

Analysis of the current state of chernozems in central Russia and the characteristics of

changes in their properties in the genetically conjugated and agrogenic series showed a significant

transformation of their morphological, morphogenetic, physical, water-physical, chemical, and

physicochemical properties. All the changes are patterned and in most cases are similar in the

considered series: these processes intensify with the transition from southern to northern subtypes in

genetically conjugated series and in the agrogenic series virgin - arable lands - irrigated

chernozems. Along with this, it was established that in the process of soil formation in chernozems,

particle size distribution fractions are redistributed inside the profile. The intensity of this process

increases with the transition from southern to northern subtypes and in the series virgin

chernozems - arable chernozems - irrigated chernozems. An analysis of the physical and

water-physical properties of virgin and arable chernozems showed a correlative relationship between

the humidization of the water regime of soils and the deterioration of the physical properties of

chernozems.

ISSN: 2237-0722

Vol. 11 No. 2 (2021)

Received: 22.02.2021 - Accepted: 02.04.2021

Plowing of virgin chernozems is accompanied by a noticeable transformation of SAC. These changes are also unidirectional and similar to those noted in the evolutionary-genetic series from ordinary to podzolized subtypes of virgin chernozems during humidization of the water regime.

The distribution of carbonates in the chernozem profiles is the result of soil-forming processes. Quantitative differences in the content of free carbonates and morphogenetic changes of the carbonate profile in the considered soil series unambiguously testify to the genetical relationship of the latter with the hydrothermal regime of soils and indicate its evolutionary direction towards neighboring, more humid subtypes.

The evolution of the humus profile of arable chernozems in the series virgin land – arable land - irrigated arable land is similar to that in the series from ordinary to podzolized subtypes of virgin analogues.

References

Aderikhin, P.G., Tikhova, E.P. 1963. Agrochemical characteristics of soils of the Central Chernozem belt. Agrochemical characteristics of soils of the USSR. M., 5–111.

Aleksandrovsky, A.L. 1984. The evolution of chernozems in the middle course of the Don during the Holocene. Soil Science, 11, pp. 5–14.

Afanasyeva, E.A. 1966. Chernozems of the Central Russian Upland. M., 224.

Akhtyrtsev, B.P., Akhtyrtsev, A.B. 1993. Soil cover of the Central Russian Chernozem region. Voronezh. VSU Publishing House, 214.

Akhtyrtsev, B.P., Lepilin, I.A. 1979. The effect of irrigation on the properties of typical chernozems in the southeast of the Central Chernozem region. Scientific reports of higher education. Biological sciences. No. 4, pp. 87-92.

Akhtyrtsev, B.P., Lepilin, I.A. 1983. The effect of agricultural use on the water-physical properties of leached chernozems of the Central Russian forest-steppe region. Soil Science. 8, pp. 91–102.

Berezin, P.N., Voronin, A.D., Shein, E.V. 1983. Soil structure: energy approach to quantification. Soil Science. 3, pp. 63–99.

Bondarev, A.G. 1982. Change in physical properties and water regime of soils during irrigation. *Problems of soil science. M.*, pp. 25–28.

Voronin, A.D., Berezin, P.N., Shein, E.V. 1986. The energy concept of the structural and functional physical properties of soils. Advances in soil science. The report of Soviet soil scientists at 13th International Congress of soil scientists. M., Nauka, pp. 13–18.

Gennadiev, A.N. 1978. The study of soil formation by the method of chronological order (the case of the soils of the Elbrus region). Soil science. 12, pp. 33–43.

Gennadiev, A.N. 1986. Factors and stages of soil development in time. *Soil Science*. 4, pp. 10–112.

ISSN: 2237-0722 Vol. 11 No. 2 (2021)

Received: 22.02.2021 - Accepted: 02.04.2021

Gennadiev, A.N., Ivanov, I.V. 1989. Soil evolution and paleo-soil science: problems, concepts, and methods of study. *Soil science*. 10, pp. 34–43.

Gerasimov, I.P. 1968. Soil metamorphosis and evolution of soil formation types. *Soil Science*. 7, pp. 147–165.

Ivanov, I.V., Aleksandrovsky, A.L. 1987. Methods of studying soil evolution. *Soil Science*. 1, 112–121.

Ivanova, E.N., Rozov, N.N. 1958. Soil taxonomy experience in the steppe zone of the USSR. *Soil Science*. 12, pp. 3–15.

Ienny, G. 1947. Factors of soil formation. M., 346 p.

Kovda, V.A. 1973. Fundamentals of the soil doctrine. Vol. 1. M., 447 p.

Kokovina, T.P. 1974. Water regime of powerful chernozems and moisture supply of agricultural crops on them. M., 304 p.

Orlov, D.P. 1985. Soil chemistry. M., 375 p.

Orlov, D.P., Biryukova, O.N. 1984. Humus state of soils as a function of their biological activity. *Soil Science*. 8, pp 39–49.

Ramazanov, R. Ya. 1977. Change of water-physical properties of carbonate chernozems depending on basic cultivation. *Soil Science*. 3, pp. 73–83.

Rode, A.A. 1984. Soil-forming process and soil evolution. Soil genesis and modern soil formation processes. M., pp. 56–136.

Rozanov, B.G. 2004. Soil morphology. M., 432 p.

Samoylova, E.M., Farmakovskaya, Yu. N., Bykovskaya, T.K. The effect of irrigation on the southern chernozems of the Kulundinskaya steppe. *Bulletin of agricultural sciences*. No. 1987. 5, pp. 37–44.

Samoylova, E.M., Tolchelnikov, Yu. P. 1991. Soil evolution. M., *Moscow State University Publishing House*, 90 p.

Utkaeva, V.F., Sapozhnikov, P.M., Schepotiev, V.N. 1986. The effect of the compaction action of agricultural machinery on the soil structure. *Soil Science*. 2, pp. 54–62.

Scheglov, D.I. 1999. The chernozems of the center of the Russian Plain and their evolution under the influence of natural and anthropogenic factors. M., Nauka, 214 p.

Scherbakov, A.P. 2001. Problems and ways of conservation and rational use of chernozems. Collection of articles of the All-Russian Scientific and Practical Conference "Russian Chernozem – 2000" M., pp. 24–34.

Scherbakov, A.P., Scheglov, D.I., Brekhova, L.I. 1988. Irrigation of chernozems of the forest-steppe zone. *Bulletin of agricultural science*. 9, pp. 120–123.

Anneka Mordhorst, Iris Zimmermann, Stephan Peth, Rainer Horn, Effect of hydraulic and mechanical stresses on cyclic deformation processes of a structured and homogenized silty Luvic Chernozem. *Soil and Tillage Research* Volume 125: 3–13 September 2012. https://doi.org/10.1016/j.still.2012.06.008

Volkov, D. S., Rogova, O.B., Proskurnin, M.A., Farkhodov, Yu.R., Markeeva, L.B. Thermal stability of organic matter of typical chernozems under different land uses. *Soil and Tillage Research* Volume 197: article 104500 March 2020. https://doi.org/10.1016/j.still.2019.104500

ISSN: 2237-0722 Vol. 11 No. 2 (2021)

Maja Bryk, Beata Kołodziej, Assessment of water and air permeability of chernozem supported by image analysis. *Soil and Tillage Research* Volume 138: 73–84 May 2014. https://doi.org/10.1016/j.still.2013.12.008

Mikhailova, E. A., Post, C. J. Organic carbon stocks in the Russian Chernozem. *Eur J of Soil Science* 57 (3): 330-336 JUN 2005. https://doi.org/10.1111/j.1365-2389.2005.00741.x

Mikhailova, E. A.; Post, C. J. Stable carbon and oxygen isotopes of soil carbonates at depth in the russian chernozem under different land use. *Soil Science*. 171(4):334-340, April 2006a.

Mikhailova, E. A., Post, C. J., Magrini-Bair, Kimberly; Castle, James W. Pedogenic carbonate concretions in the russian chernozem. *Soil Science*. 171(12), pp. 981–991, December 2006b. https://doi: 10.1097/01.ss.0000235232.09686.ea

Khokhlova, O., Myakshina, T., Kuznetsova, A., 2020. Origins of hard carbonate nodules in arable Chernozems in the Central Russian Upland. *Eur J of Soil Science* FEB. https://doi.org/10.1111/ejss.12948

Ponizovsky, A. A.; Studenikina, T. A.; Mironenko, E. V.; Kingery, W. L. Copper(ii) retention by chernozem, gray forest, and dernovo-podzolic soils: ph effect and cation balance. *Soil Science*. 166(4), pp. 239–248, April 2001.

Y.-L. Zhang L.-J. Li S.-H. Yao J.-D. Mao K. Schmidt-Rohr D. C. Olk X.-Y. Cao J.-F. Cui B. Zhang. Distinct changes in composition of soil organic matter with length of cropping time in subsoils of a Phaeozem and Chernozem. *Eur J of Soil Science* 69 (5): 868-878 JUL 2018. https://doi.org/10.1111/ejss.12688.

Ponizovsky, A. A., Studenikina, T. A., Mironenko, E. V., & Kingery, W. L. (2001). Copper (II) retention by chernozem, gray forest, and dernovo-podzolic soils: pH effect and cation balance. *Soil science*, *166*(4), 239-248.

https://journals.lww.com/soilsci/Abstract/2001/04000/copper_ii__retention_by_chernozem,_gray_forest,.3.aspx

ISSN: 2237-0722 Vol. 11 No. 2 (2021)